## HOW LOUD IS YOUR PROJECT AND HOW MUCH DOES IT STINK?

14 YEARS OF AGENCIES, NEIGHBORS & THE PUBLIC


### THE STORY OF THE CRC MARINE TERMINAL

Brady Wale - Engineering Manager Columbia River Carbonates

Francis Naglich - Sr. Wetlands Biologist | Principal | Ecological Land Services









## COLUMBIA RIVER CARBONATES

A Limited Partnership Established in 1985

> (BMI) Bleeck Management - 55%

(NWC) Northwest Carbonates - 45% (Omya)





## WHAT IS CALCIUM CARBONATE?

(also called Limestone)

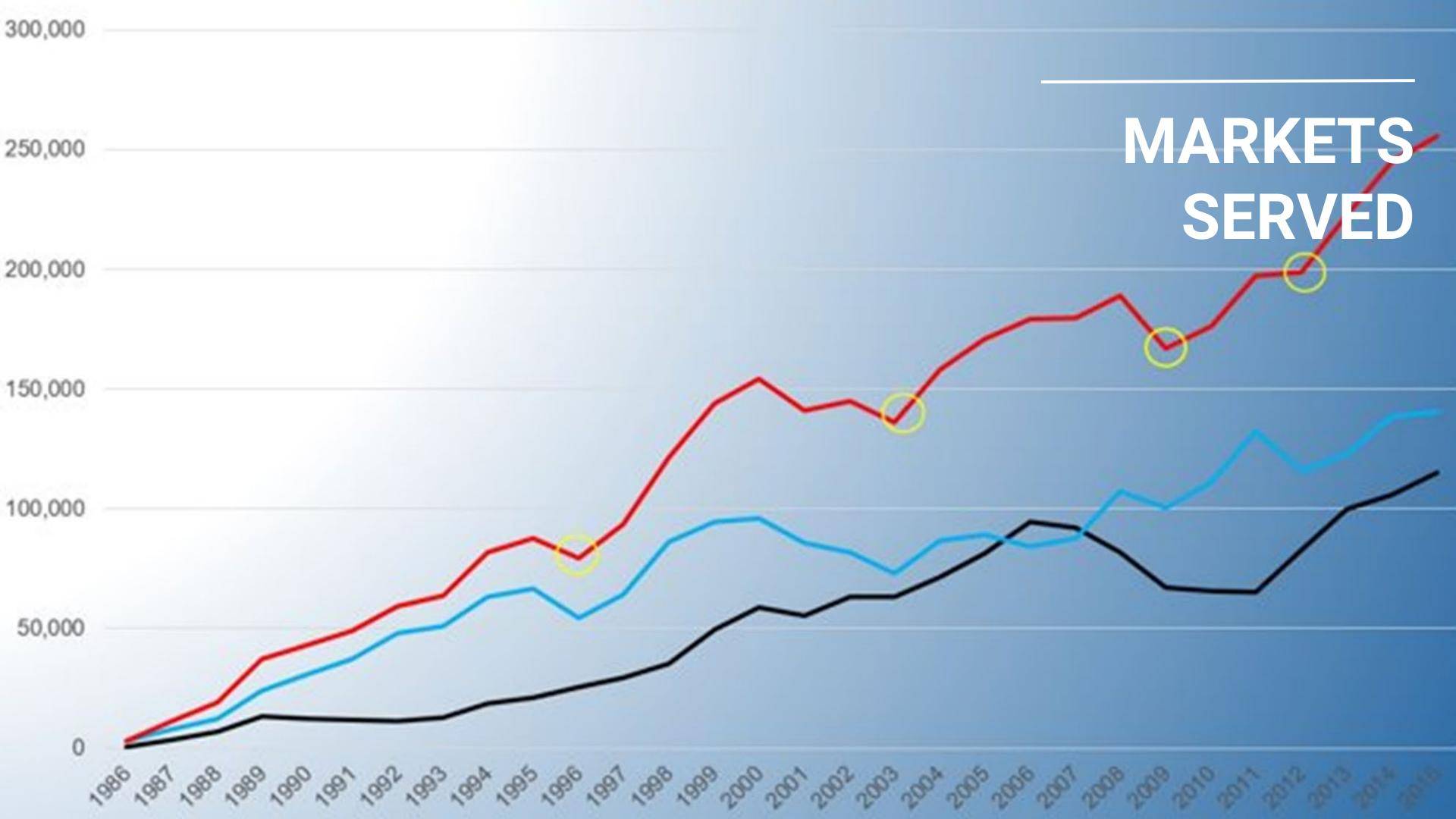
Calcium carbonate, a non-toxic and non caustic compound, is naturally present in the earth, rivers, and oceans.

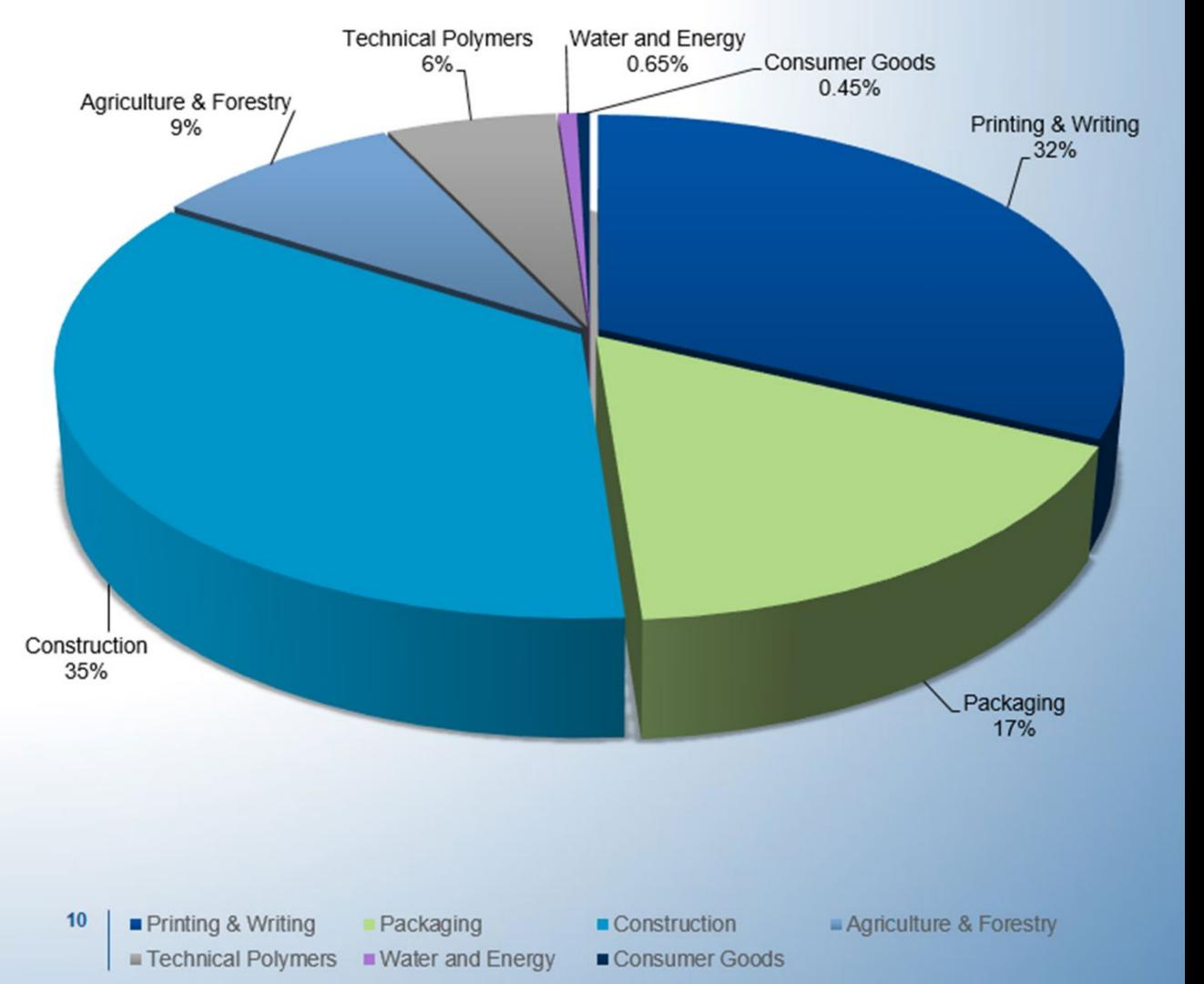
On average, calcium carbonate stones are about the same size as a grapefruit.

Calcium carbonate is an industrial mineral, that widely serves as a filler and pigment in:

- Paper
- Polymers
- Building Materials
- Food
- Feed
- Pharma
- Cosmetics
- Environment
- Agriculture
- Energy







#### MARKETS SERVED



# PAPER & PACKAGING







#### CONSTRUCTION



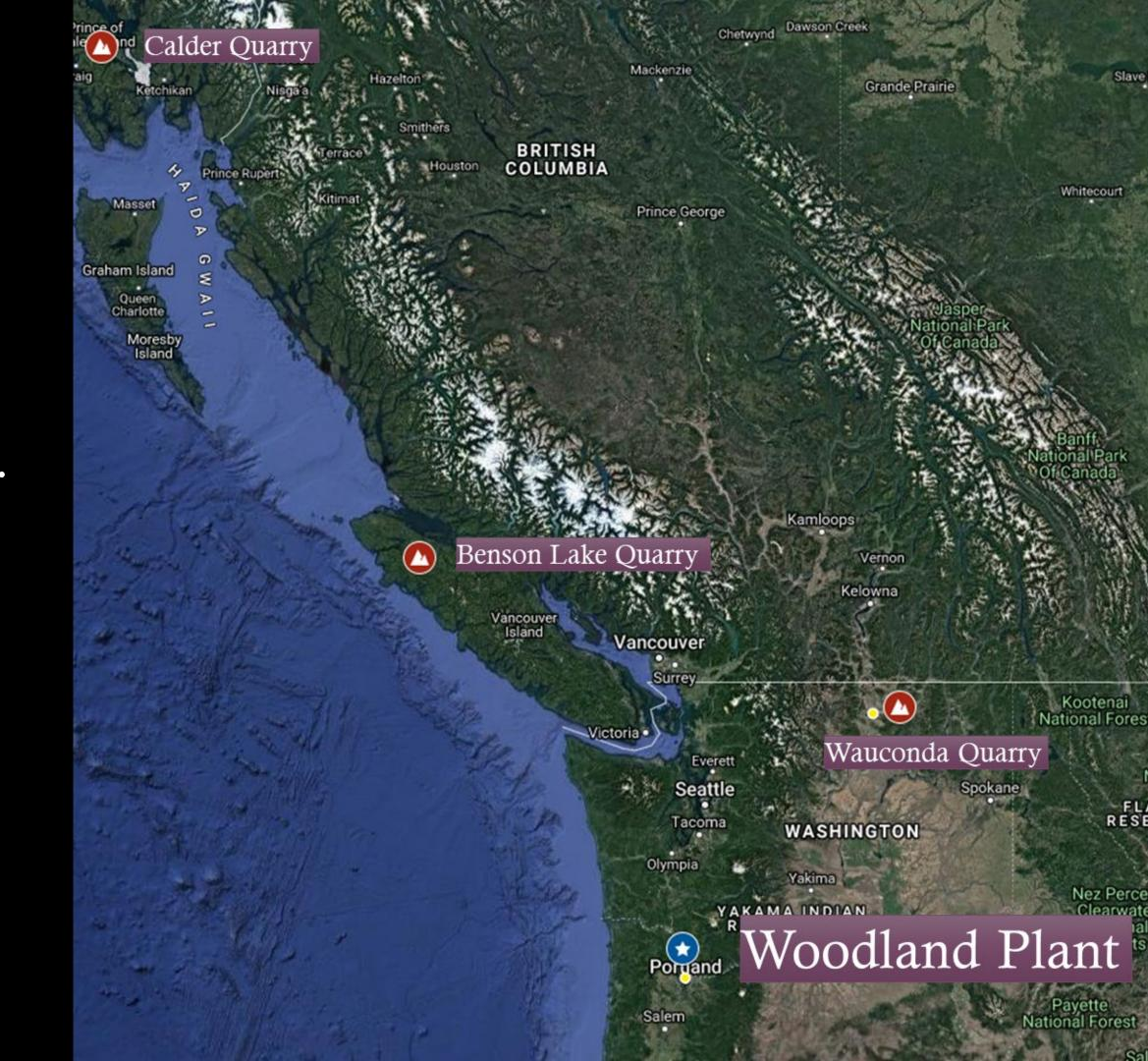
#### OTHER MARKETS

# NEW MARKET FOCUS



### YEAR 2010 SHIFT IN STONE SUPPLY LOCATION

Shift from rail transport to barge
—SE Alaska to Portland—
trucked 60 miles roundtrip on I-5.









Stone Storage and Barge Loadout Operation - Calder Mine on Prince of Wales Island





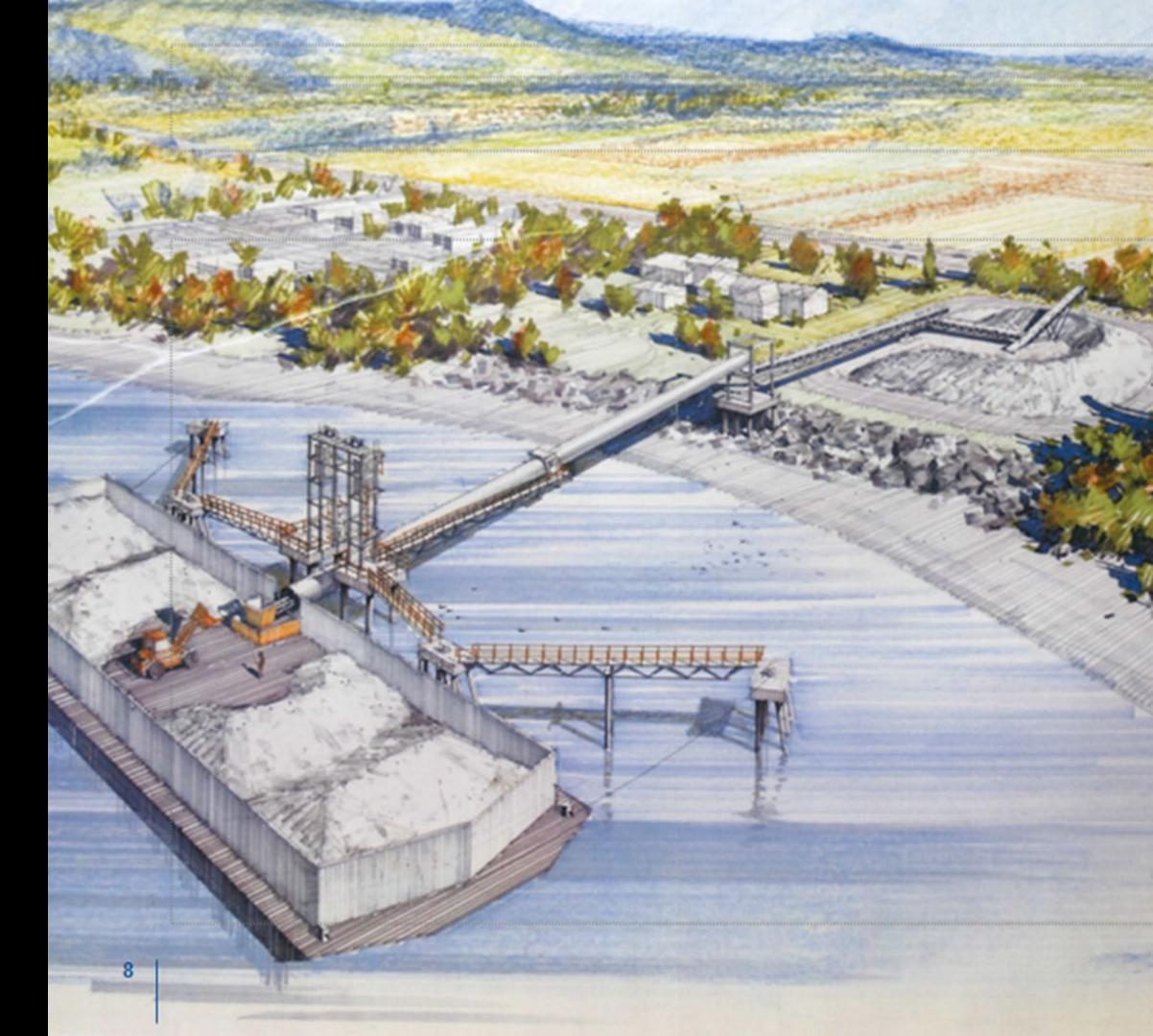


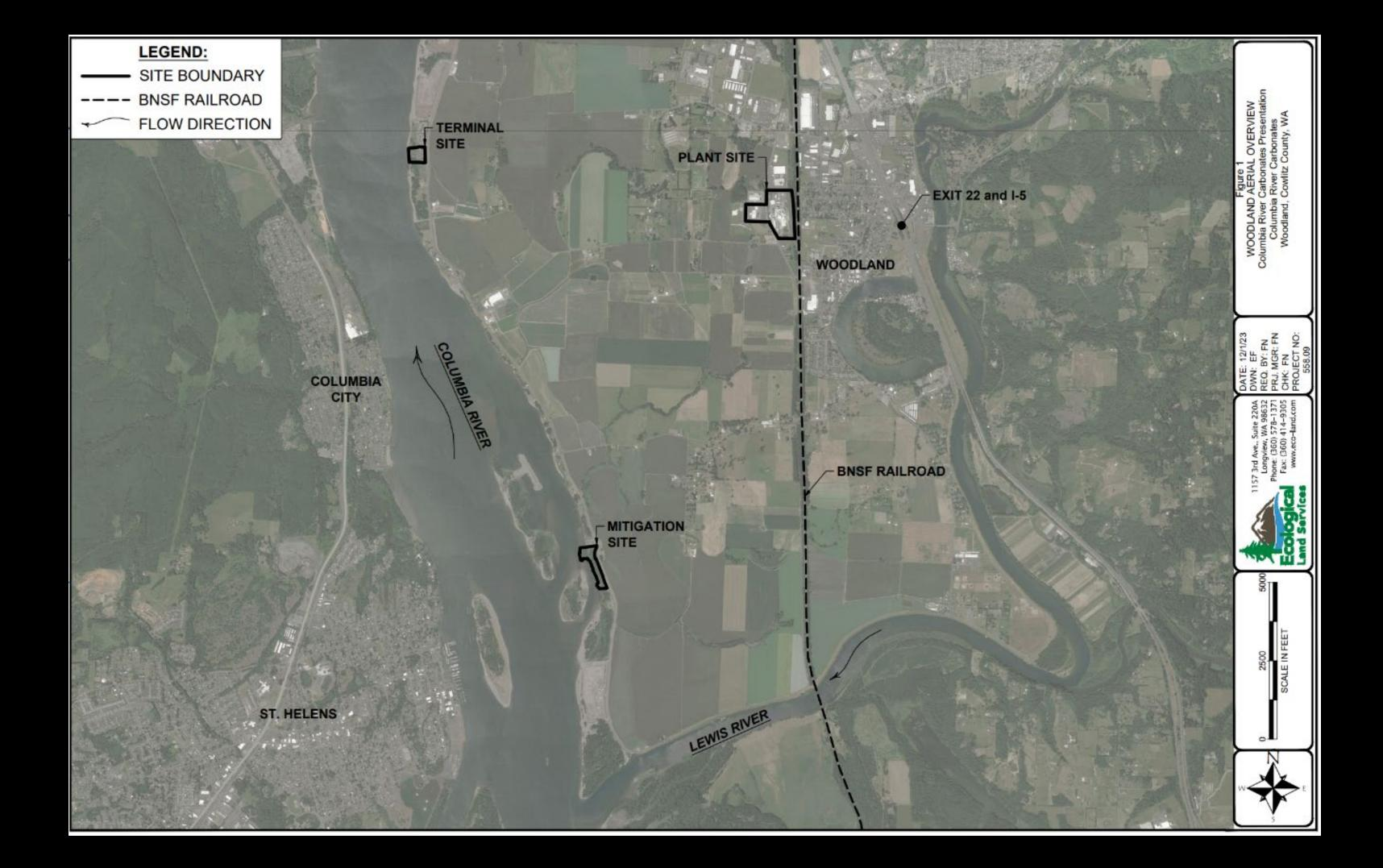
Stone loaded onto transport trucks and hauled to the Woodland plant



# NEED: WOODLAND MARINE TERMINAL FOR CRC

Short haul saves costs and gets trucks off the freeway





## TERMINAL SITE AQUIRED

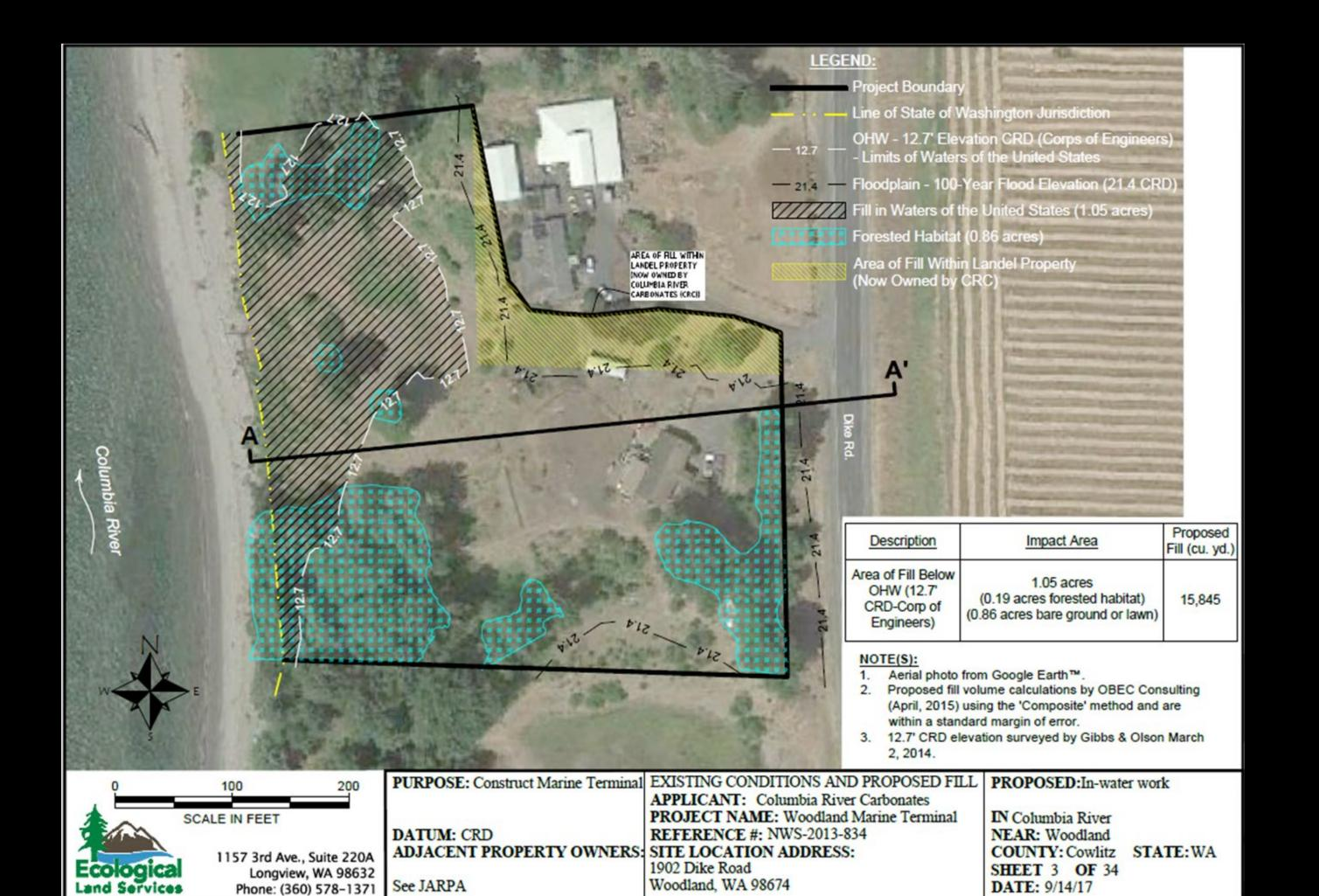
Zoning \\
Location \\
Bathymetry \\



## ENTITLEMENT PHASE BEGINS:

5 acre site 10 agency approvals needed





## POTHOLES AT THE START: PROPERTY DISPUTE WITH PORT AND PR KICK-OFF MEETING FLOP

Woodland firm plans \$10M project

Port of Woodland sued over property sale

Fliers target Woodland port official

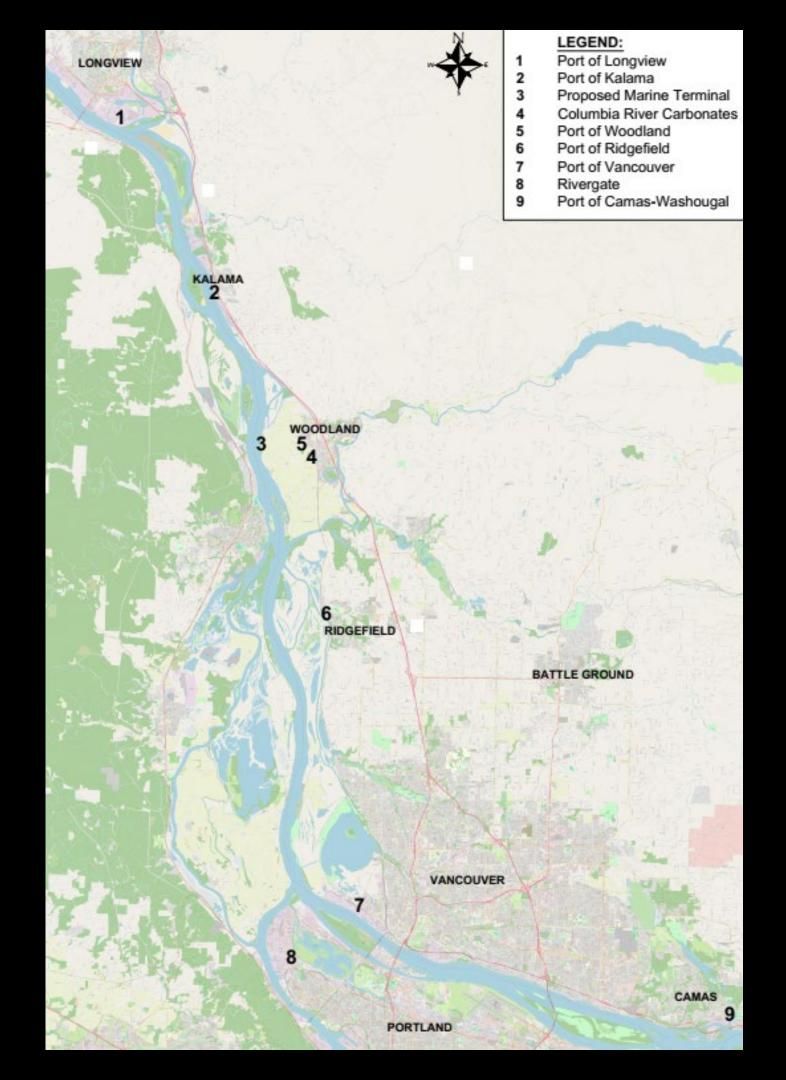
Company owner has been locked in land dispute with commissioners

PATCH: TOTAL RE-THINK OF APPROACH

## POTHOLE: WASHINGTON DEPARTMENT OF ECOLOGY

"Why can't you just use an existing port facility closer to Woodland?"

PATCH: ROBUST ANALYSIS OF PORT OPTIONS - LONGVIEW TO CAMAS-WASHOUGAL



## POTHOLE (OR SINKHOLE?) Citizens Against the Barge Terminal

#### CABT Appeals:

- Noise
  - Traffic
  - "Wetlands"
  - and just about everything else

PATCH: CRC (AND ECOLOGY) WINS AT SHORELINES HEARINGS BOARD (2 YEARS)



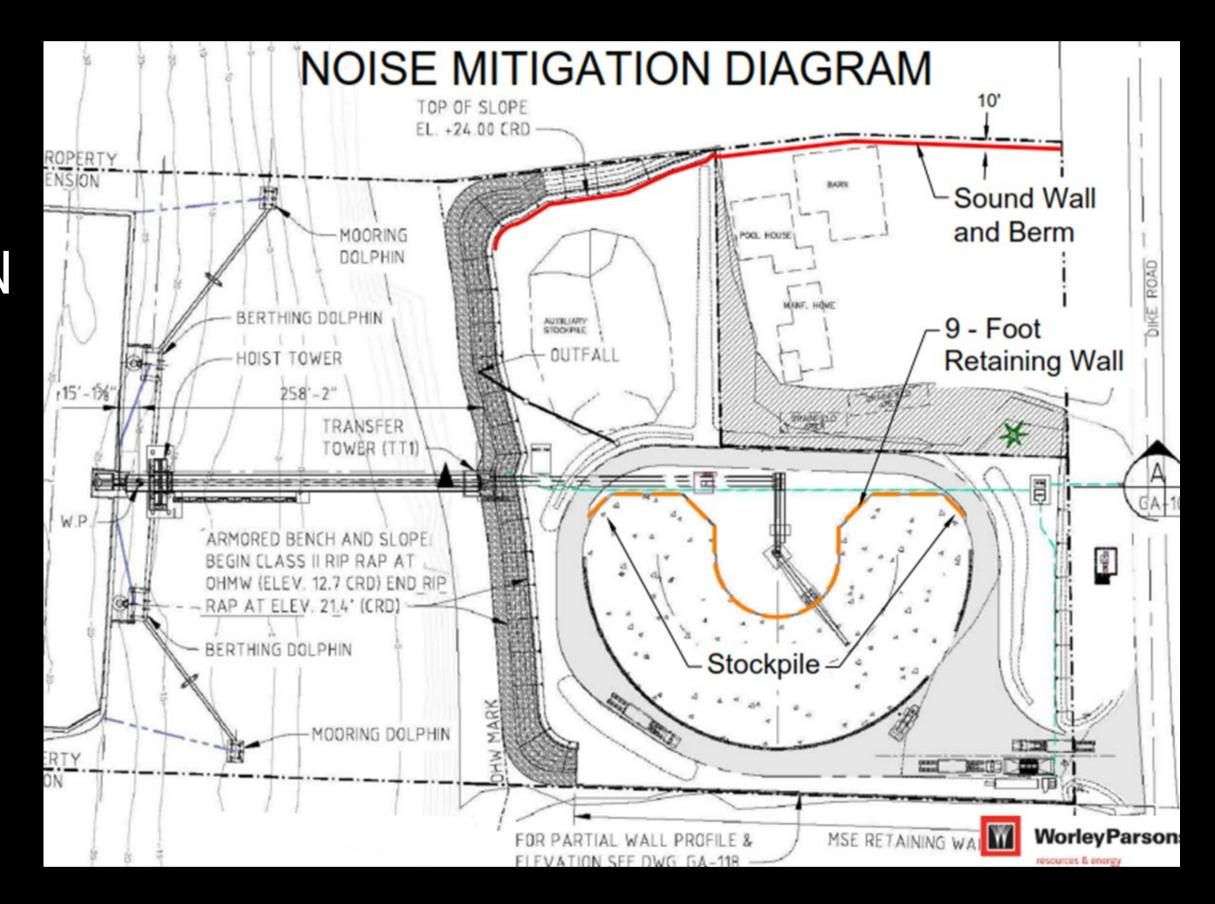




#### PATCH:

#### NOISE MITIGATION PLAN SOUND WALLS BERM

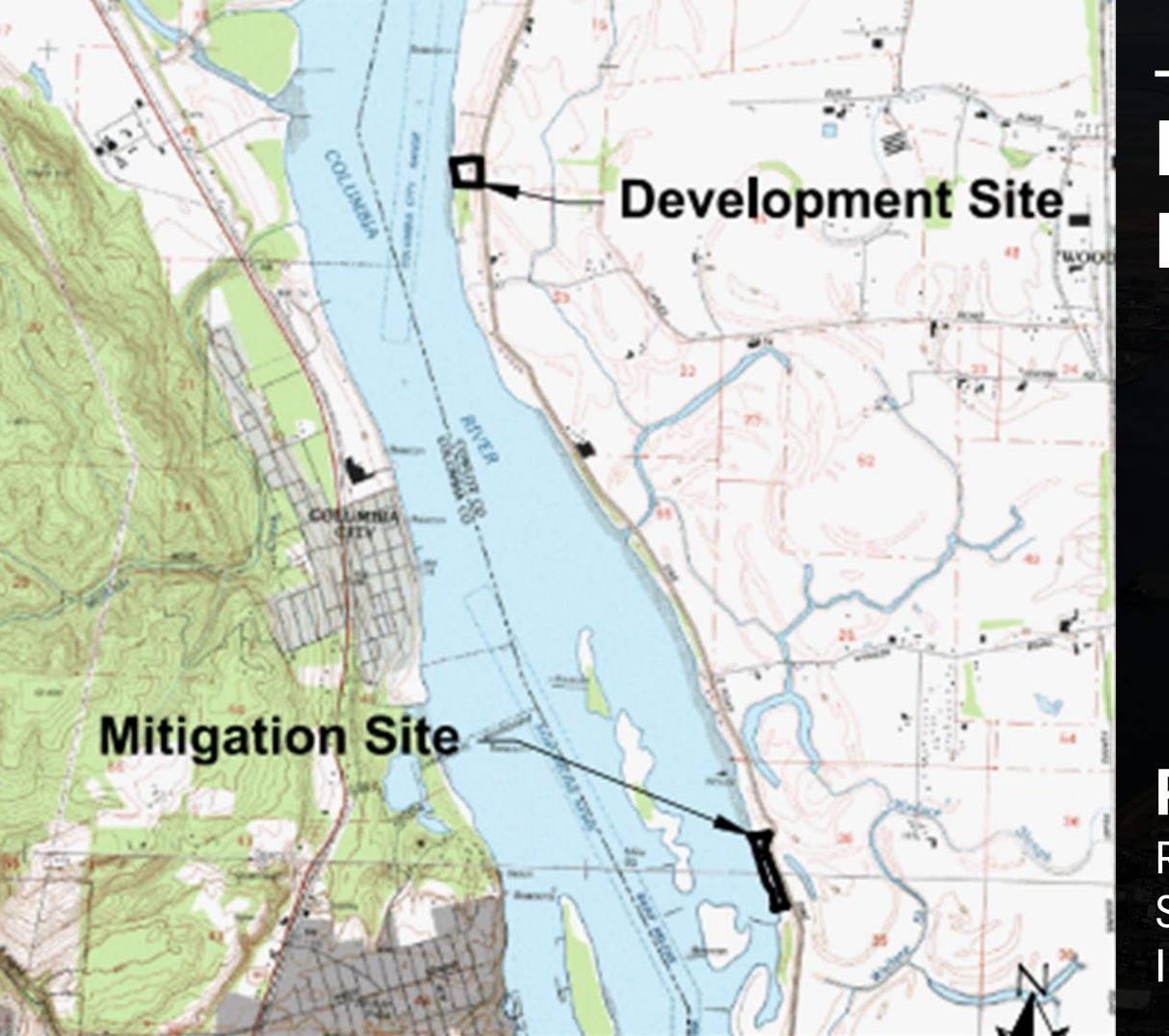
(SHB Condition)





# PATCH: LIMIT BARGE DOCKING ON BUSY FISHING WEEKENDS (SHB CONDITION)

"Displacement of 4-6 boats for a total of four days a month would be the maximum impact on hog line anglers." - ELS



## MITIGATION SITE PLAN


#### POTHOLE:

REQUIRES MITIGATION PLAN FOR SHORELINE/AQUATIC IMPACTS INCLUDING PUBLIC ACCESS

## MITIGATION SITE PLAN

#### PATCH:

SHORELINE SITE UPSTREAM
ACQUIRED FOR BOTH MITIGATION
AND PUBLIC ACCESS



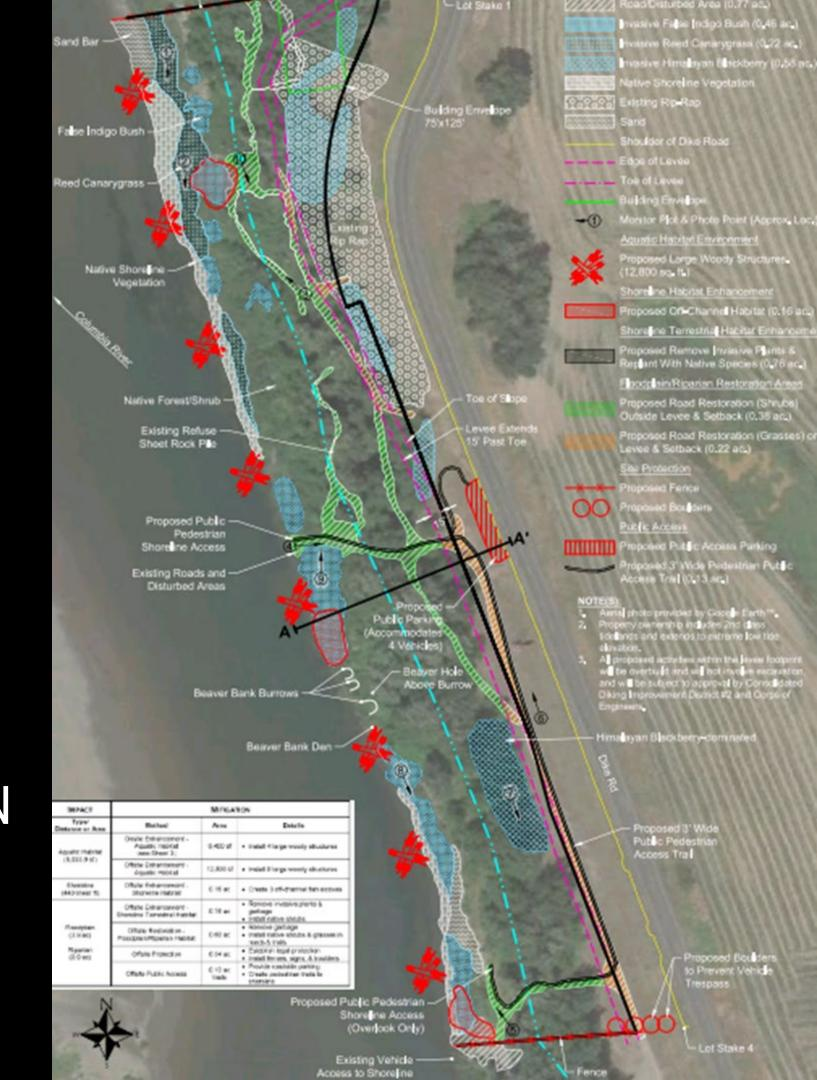
## 6+ ACRES PREVIOUSLY PLATTED FOR SINGLE FAMILY RESIDENCE



#### MITIGATION MEASURES: OFF SITE

#### PATCH:

RESTORATION, ENHANCEMENT & PRESERVATION OF 6+ ACRES OF HIGHER FUNCTIONING AQUATIC/RIPARIAN HABITAT ON THE COLUMBIA RIVER.



# MITIGATION SITE: OCTOBER 2014

Before Mitigation



# MITIGATION SITE: OCTOBER 2015

Before Mitigation



#### MITIGATION SITE: 2023

After Mitigation





#### MITIGATION SITE: 2023

After Mitigation

